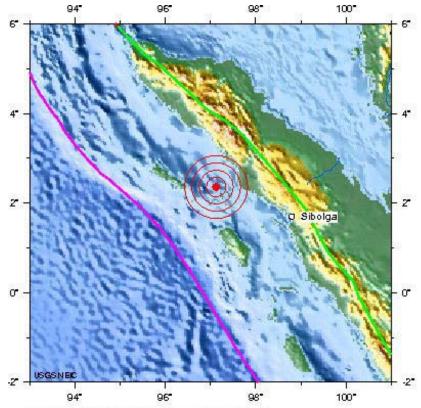


A major 7.7 earthquake occurred Tuesday 205 km (125 miles) westnorthwest of Sibolga, Sumatra, Indonesia. There was widespread panic as residents rushed to higher ground. Local media report that hundreds of houses have been damaged, and there are electricity blackouts across the province. Following the earthquake, people remained out on the streets, wary of aftershocks.

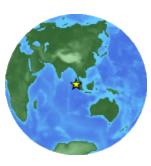


Residents sit on a truck as they prepare to flee after an earthquake in Banda Aceh on Sumatra island, Indonesia, Tuesday, April 6, 2010. A 7.7 earthquake shook Indonesia's northwest island of Sumatra early Tuesday, prompting a brief tsunami warning and sending residents rushing for higher ground.

(AP Photo/Heri Juanda)



Images courtesy of the U.S. Geological Survey



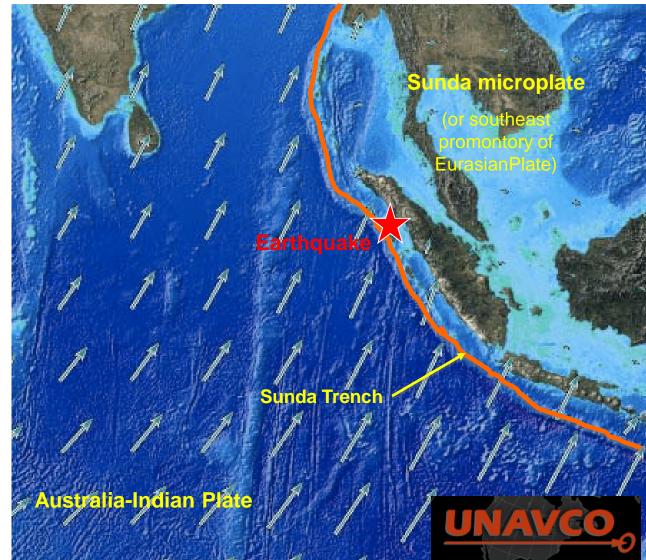
USGS



The red star shows the epicenter of the earthquake while the arrows show the direction of motion of the Australia-Indian Plate.

At the location of this earthquake, the Australia-Indian Plate moves northnortheast with respect to the Sunda microplate at a velocity of approximately 60-65 mm/yr.

The Sunda trench axis strikes approximately N 37°W. The Indian Ocean crust is moving in an azimuth of ~ N 23°E relative to Southeast Asia, giving an angle of obliquity of 60°.



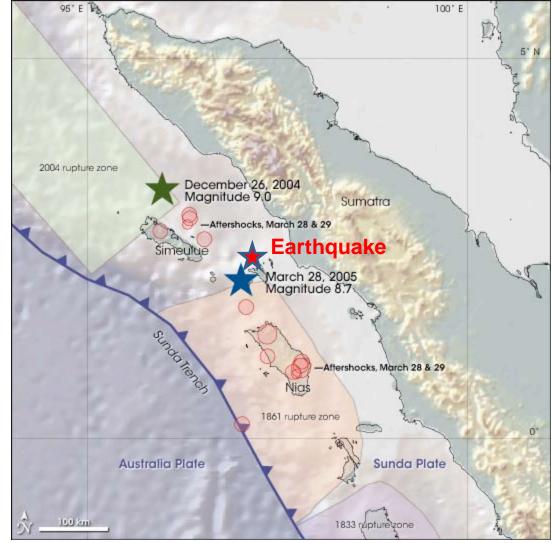
UNAVCO



The subduction zone surrounding the immediate region of this event last slipped during the M8.6 earthquake of March 2005, and today's event (red star) appears to have occurred within the rupture zone of that earthquake.

Within a few years, almost the entire length of the Sumatra megathrust has ruptured:

- two M7.3 earthquakes 125 km to the north in 2002 and 2008;
- a M9.1 earthquake that ruptured to within 125 km north of this earthquake in 2004;
- a M7.9 earthquake 250 km to the south in 2007;
- a M8.4 earthquake 375 km to the south in 2007;
- and a M7.5 earthquake 260 km to the south near in 2009.



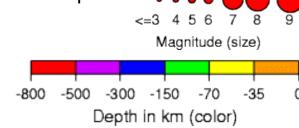
NASA

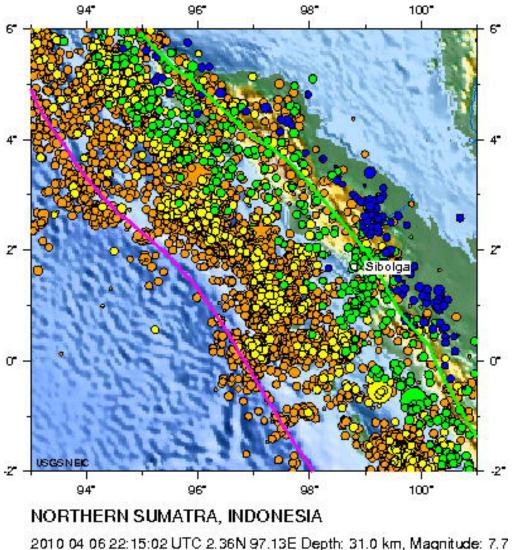


The Indonesian region is one of the most seismically active zones of the earth. The map on the right shows historic earthquake activity near the epicenter (star) from 1990 to present.

As shown on the cross section, earthquakes are shallow (orange dots) at the SundaTrench (purple line) and increase to 300 km depth (blue dots) towards the northeast as the Australia-Indian Plate dives beneath the Sunda microplate.

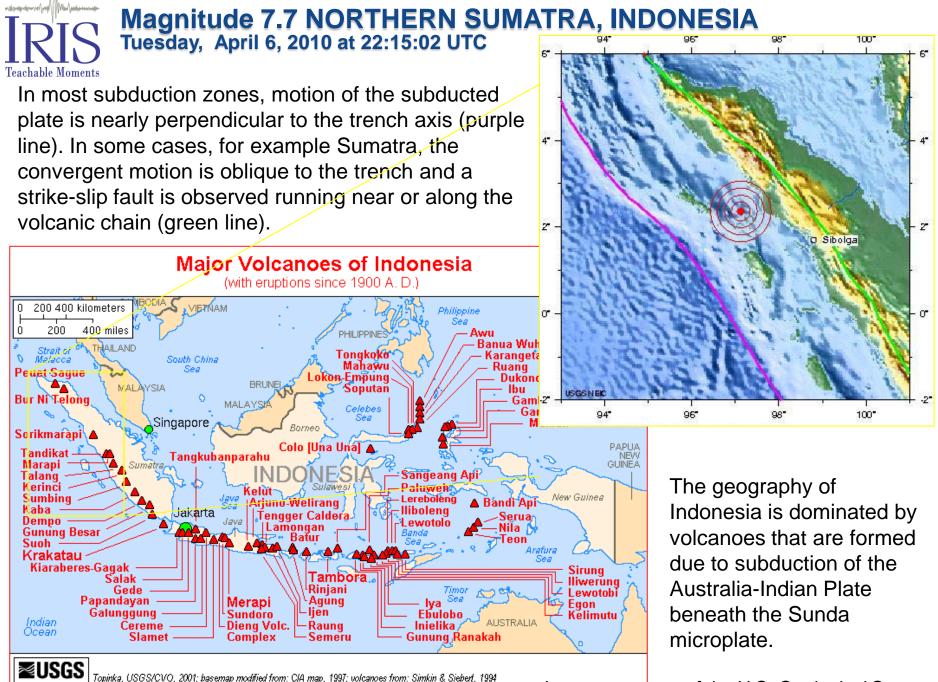
The earthquake of April 6, 2010 nicely fits the pattern of depths for earthquakes that occur on the subsurface interface between the Australia – Indian Plate and the Sunda microplate.





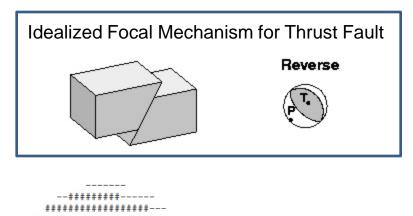
Seismicity 1990 to Present

Image courtesy of the U.S. Geological Survey



Images courtesy of the U.S. Geological Survey

This Sumatra earthquake occurred as a result of thrust faulting on or near the subduction interface plate boundary between the Australia-India and Sunda plates. On the basis of the currently available fault mechanism information and earthquake depth, it is likely that this earthquake occurred along the plate interface.

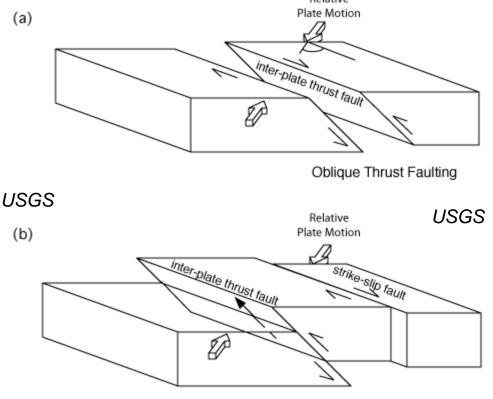


\_\_\_\_\*\*\*\*\*\*\*\*\*

\_\_\_\_\_

USGS Centroid Moment Tensor

Solution



Decoupled: Pure Thrust and Strike-Slip Faulting

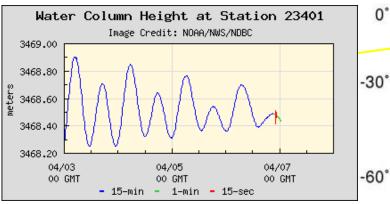
The tension axis (T) reflects the minimum compressive stress direction. The pressure axis (P) reflects the maximum compressive stress direction.

Images courtesy of the U.S. Geological Survey

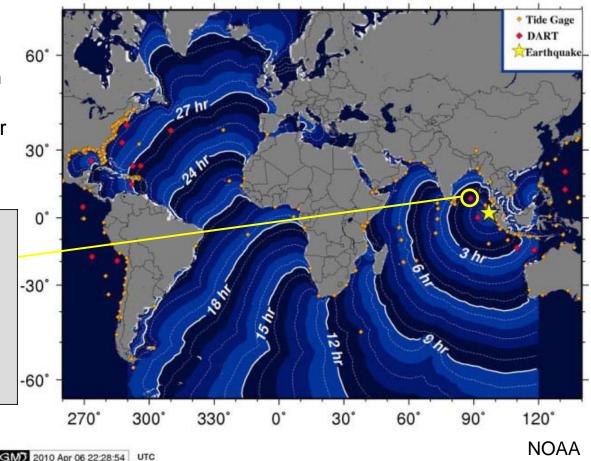


This map shows projected tsunami travel times from this earthquake.. This map indicates forecasted times only, not that a wave traveling those distances has actually been generated. Tsunami monitoring systems have been strategically deployed near regions with a history of tsunami generation, to ensure measurement of the waves as they propagate towards coastal communities and to acquire data critical to real-time forecasts.

A nearby tsunami buoy detected a small elevation in wave height from this earthquake (indicated in red on the graph below). This caused a local tsunami watch to be issued for Indonesia but that watch has now been cancelled.

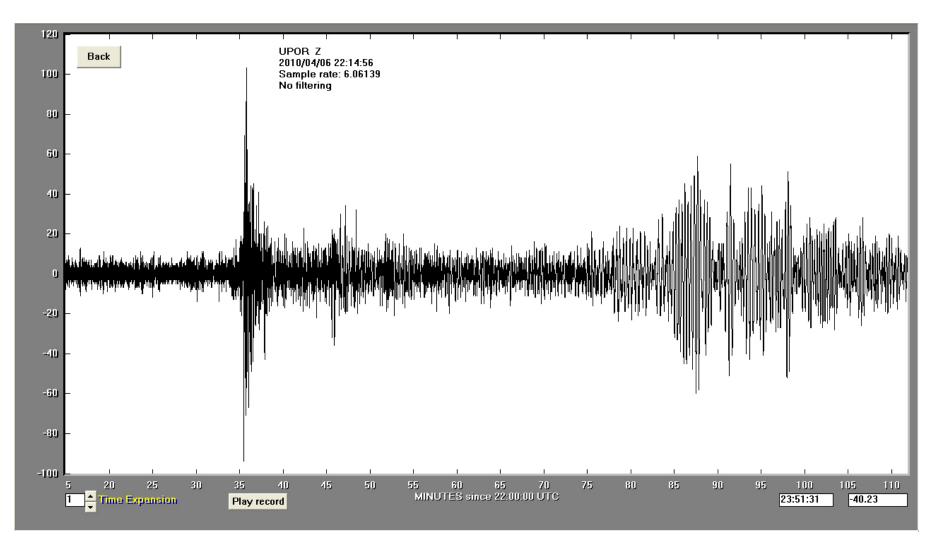


Thailand Meteorological Department (TMD) STB - SAIC Tsunami Buoy (DART II payload)



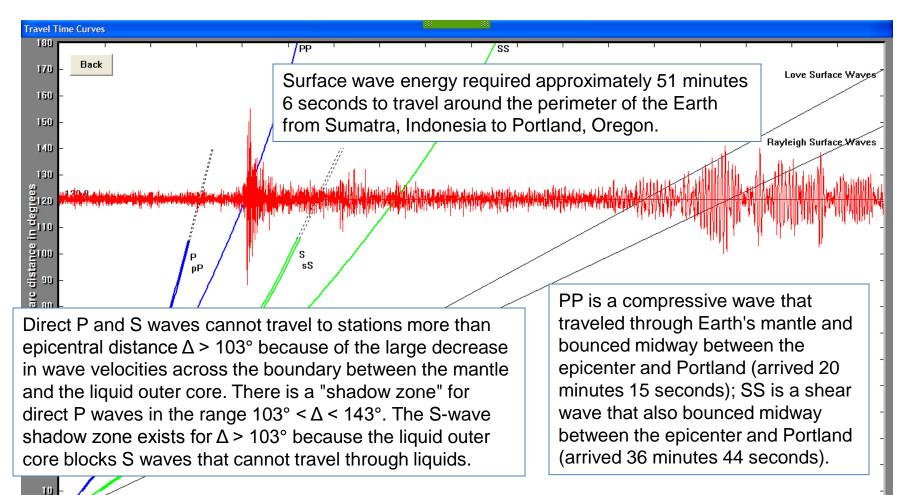


The record of the M7.7 Northern Sumatra, Indonesia earthquake on the University of Portland seismometer (UPOR) is illustrated below.



able Moment

Portland is about 13,408 km (~8331 miles, 120.79 degrees) from the location of this earthquake.



Minutes

80

85

30



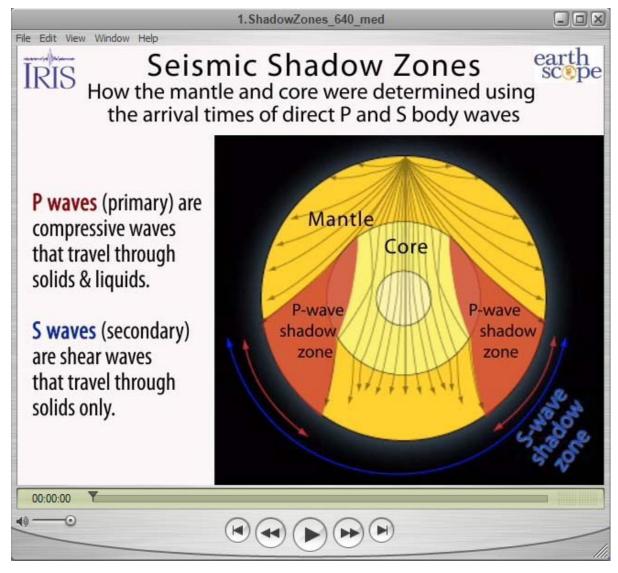
**Quick Time Required** 

Animation explaining the seismic shadow zone.

Epicentral distance is the angle formed by the intersection of the line from the earthquake to Earth's center with the line from the observing point to the Earth's center.

S waves are seen up to a distance of 104° from an earthquake, but direct S waves are not recorded after this distance.

P waves also have a shadow zone between 104° and 140°.

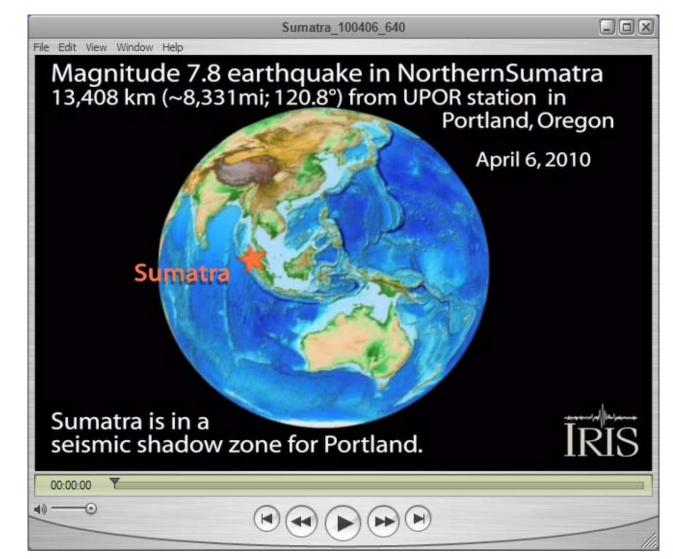


Jenda Johnson



#### **Quick Time Required**

Animation of the generalized path of seismic waves traveling from the Sumatra earthquake to a seismometer in Portland, Oregon



Jenda Johnson