

Two deep 7.6 magnitude earthquakes have shaken a sparsely populated jungle region near the Peru-Brazil border in southeast Peru. There were no immediate reports of injuries or damage.

The second M 7.6 earthquake followed the first by 5 minutes; the events were separated by approximately 50 km horizontally and 6 km vertically.

The second earthquake was almost certainly triggered by the first earthquake.

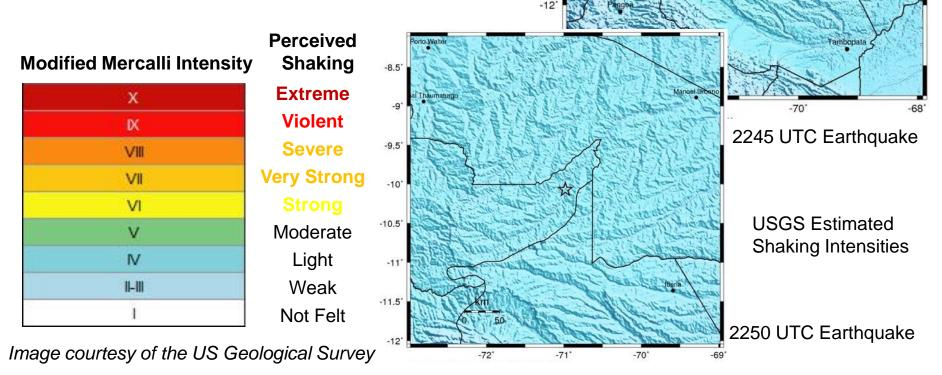


The Modified-Mercalli Intensity scale is a twelve-stage scale, from I to XII, that indicates the severity of ground shaking.

Teachable Moments

Magnitude 7.6 & 7.6 PERU Tuesday, November 24, 2015 at 22:45:38 UTC Tuesday, November 24, 2015 at 22:50:52 UTC

The entire region experienced weak shaking from both of these earthquakes due to their depth, both greater than 600 km (373 miles).



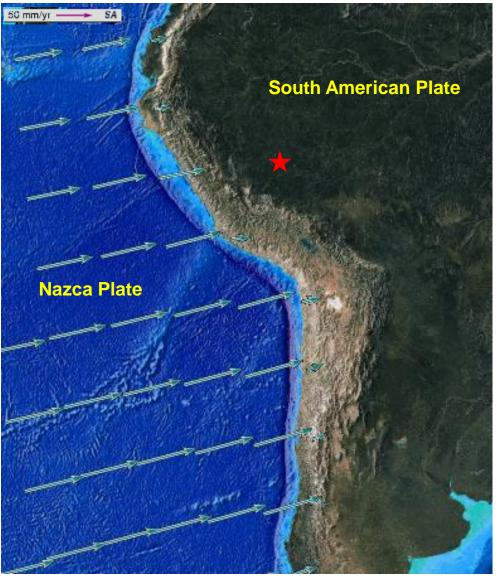
-10



### Magnitude 7.6 & 7.6 PERU Tuesday, November 24, 2015 at 22:45:38 UTC Tuesday, November 24, 2015 at 22:50:52 UTC

This map shows the rate and direction of motion of the Nazca Plate with respect to the South American Plate.

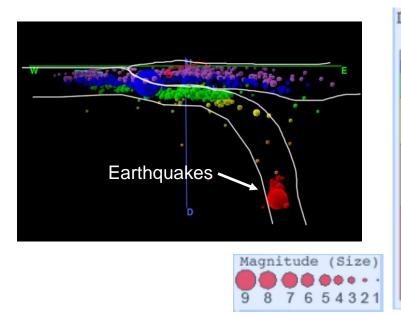
At the location of the earthquakes, the Nazca Plate subducts to the east under the South America Plate at a velocity of about 69 mm/yr.

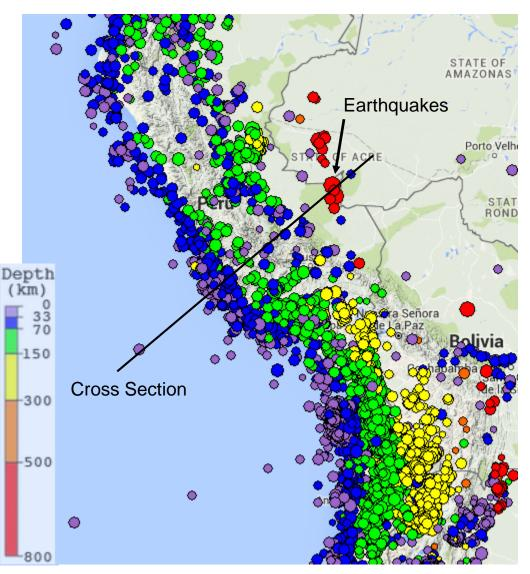




#### RIS hable Moments Magnitude 7.6 & 7.6 PERU Tuesday, November 24, 2015 at 22:45:38 UTC Tuesday, November 24, 2015 at 22:50:52 UTC

Epicenters are shown on a map of regional historic seismicity on the right. On the cross section below, intermediate and deep earthquakes within the Nazca Plate illustrate its angle of subduction beneath the South American Plate.





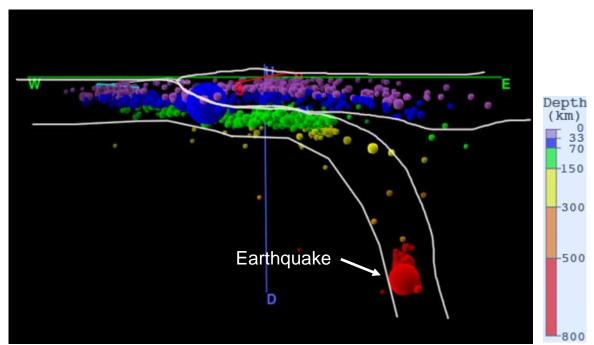
Map generated using Interactive IRIS Earthquake Browser

## InstructionMagnitude 7.6 & 7.6 PERUTuesday, November 24, 2015 at 22:45:38 UTCTuesday, November 24, 2015 at 22:50:52 UTC

To produce earthquakes, rocks must be brittle so they can accumulate elastic energy as they bend then rapidly release that energy during earthquake rupture. Rocks are brittle at low temperatures but become viscoelastic when they reach temperatures of about 600  $^{\circ}$  C.

With the exception of subducting oceanic plates, rock in Earth's mantle below about 100 km depth is viscoelastic and cannot rupture to produce earthquakes.

However, rapidly subducting cool oceanic plates can reach depths up to about 700 km into the hot mantle and continue to produce earthquakes. The deepest earthquakes are thought to be due to phase changes of minerals in the high pressure and temperature conditions at those depths.

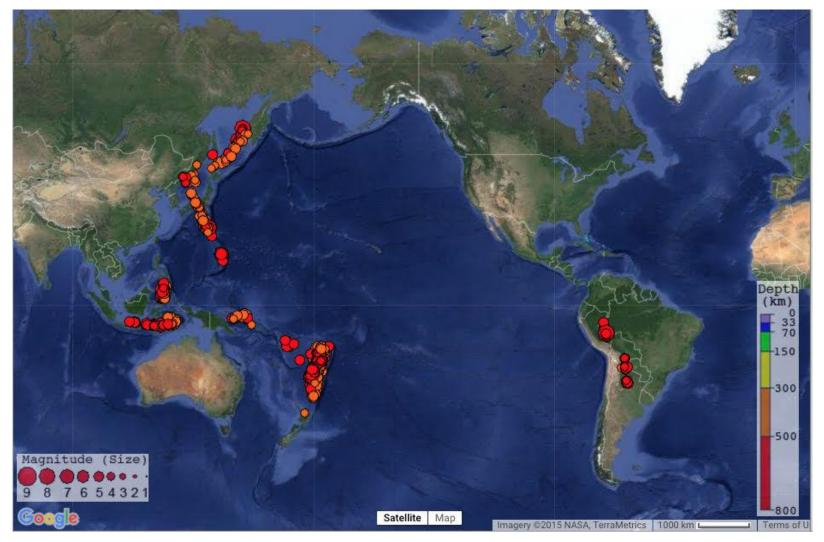


Exploring a three-dimensional view from the IRIS Earthquake Browser.



### Magnitude 7.6 & 7.6 PERU Tuesday, November 24, 2015 at 22:45:38 UTC Tuesday, November 24, 2015 at 22:50:52 UTC

Locations where these deep large earthquake occur.



Map created using the IRIS Earthquake Browser: www.iris.edu/ieb

# Teachable Moments

2245 UTC

Т

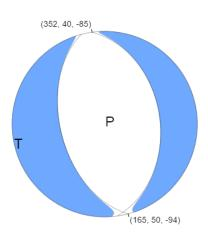
2250 UTC

(355, 27, -74)

Ρ

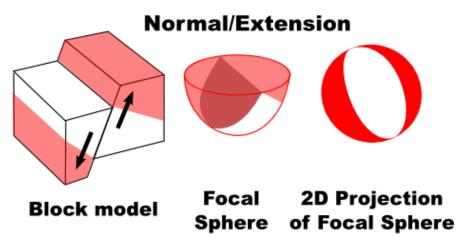
(157, 64, -98)

#### Magnitude 7.6 & 7.6 PERU Tuesday, November 24, 2015 at 22:45:38 UTC Tuesday, November 24, 2015 at 22:50:52 UTC



Both earthquakes occurred as the result of normal faulting at a depth of approximately 600 km, almost 700 kilometers east of the Peru-Chile Trench within the subducted oceanic lithosphere of the Nazca Plate.

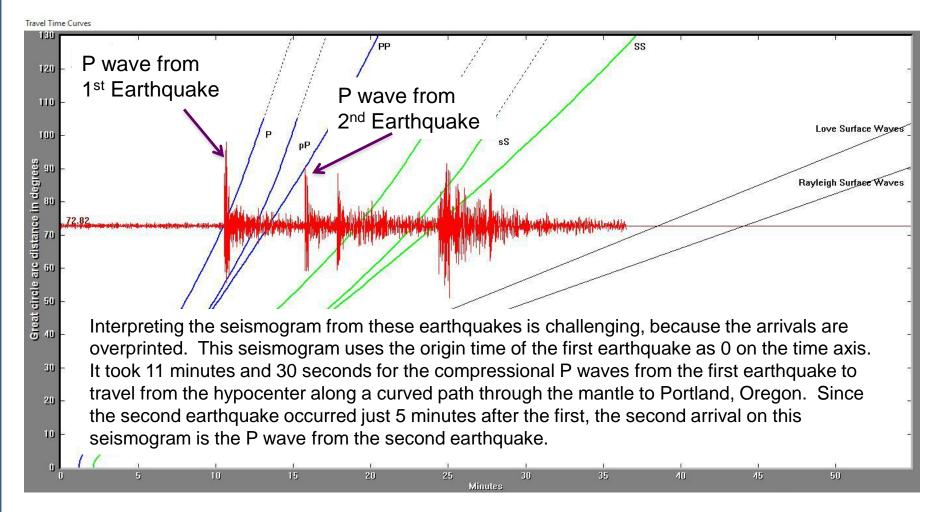
The two events also had approximately the same focal mechanism. Focal mechanisms indicate rupture occurred on a normal fault dipping moderately to either the east-northeast or to the west-southwest.



Shaded areas show quadrants of the focal sphere in which the P-wave first-motions are away from the source, and unshaded areas show quadrants in which the P-wave first-motions are toward the source. The letters represent the axis of maximum compressional strain (P) and the axis of maximum extensional strain (T) resulting from the earthquake.



The record of the M7.6 earthquakes on the University of Portland seismometer (UPOR) is illustrated below. Portland is 8087 km (5025 miles, 72.86°) from this earthquake.





Magnitude 7.6 & 7.6 PERU Tuesday, November 24, 2015 at 22:45:38 UTC Tuesday, November 24, 2015 at 22:50:52 UTC

### **Teachable Moments are a service of**

IRIS Education & Public Outreach and The University of Portland





