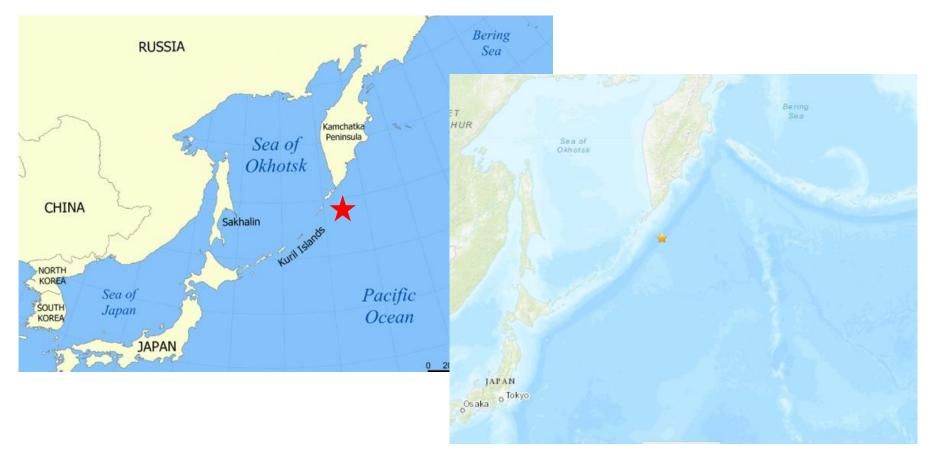


A magnitude 7.5 earthquake occurred 218.6 km (135.9 mi) SSE of Severo-Kuril'sk, Sakhalin Oblast, Russia at a depth of 56.7 km (35.2 miles). There have been no reports of damage or injuries and the earthquake prompted a tsunami watch that was later cancelled.





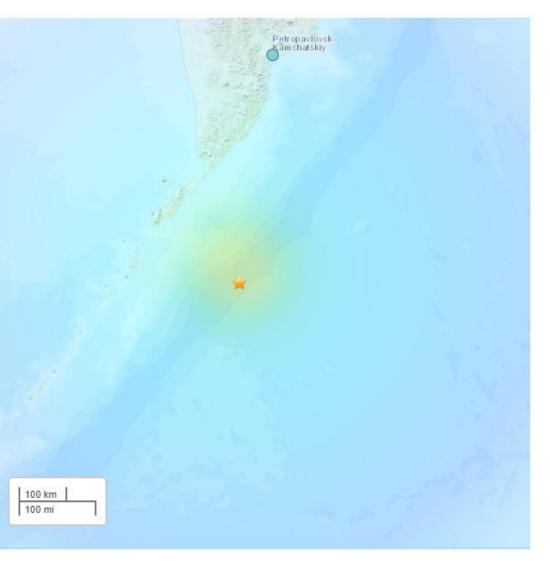


The Modified-Mercalli Intensity scale is a twelve-stage scale, from I to XII, that indicates the severity of ground shaking. Intensity is dependent on the magnitude, depth, local geology, and location.

The islands closest to the earthquake only felt light shaking.

	х
len i	DX
	VIII
	VII
	VI
	V
	IV
	II-III
	1

Perceived Shaking Extreme Violent Severe ery Strong Strong Moderate Light Weak Not Felt




USGS Estimated shaking intensity from M 7.5 Earthquake

Image courtesy of the US Geological Survey

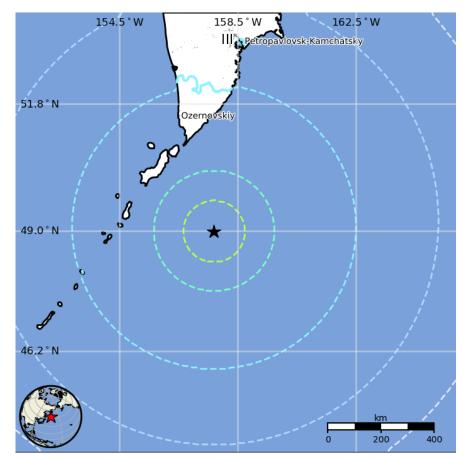


The USGS PAGER map shows the population exposed to different Modified Mercalli Intensity (MMI) levels.

The USGS estimates that 192,000 people felt light shaking from this earthquake.



USGS PAGER Population Exposed to Earthquake Shaking



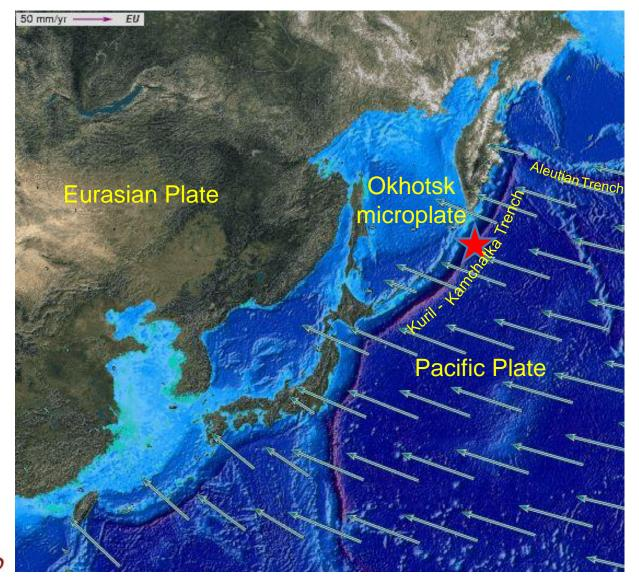
The color coded contour lines outline regions of MMI intensity. The total population exposure to a given MMI value is obtained by summing the population between the contour lines. The estimated population exposure to each MMI Intensity is shown in the table.

Image courtesy of the US Geological Survey



The blue arrows on this map show the motion of the Pacific Plate with respect to the Okhotsk microplate and the much larger Eurasian Plate. The red star is the epicenter of the March 25, 2020 M7.5 earthquake in the Kuril-Kamchatka Trench.

The Pacific Plate subducts into the Kuril-Kamchatka Trench beneath the Okhotsk microplate at a rate of about 80 mm/yr (8 cm/yr).

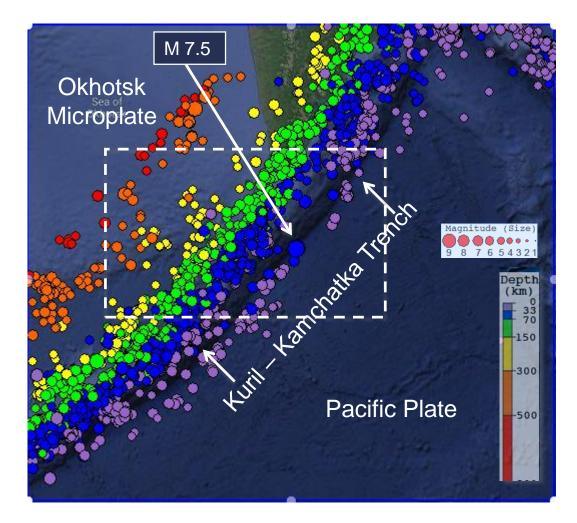






The map on the right shows regional seismicity along the Kuril-Kamchatka Trench. Earthquake depths in the Kuril-Kamchatka subduction zone increase from southeast to northwest as the Pacific Plate dives deeper beneath the Okhotsk microplate.

This earthquake is located just east of the axis of the Kuril-Kamchatka Trench. A cross section of earthquakes within the area outlined by the dashed rectangle is shown in the next slide.

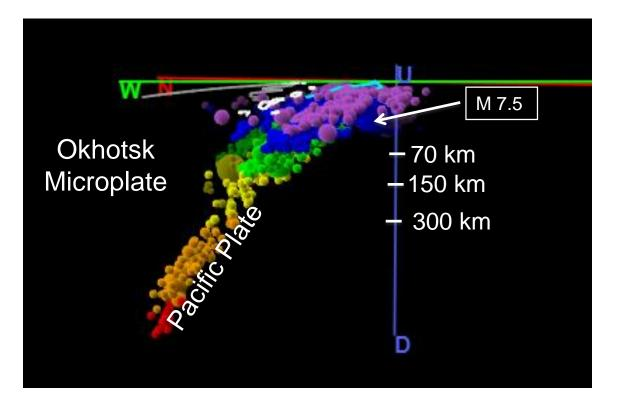


Map created using the IRIS Earthquake Browser: www.iris.edu/ieb



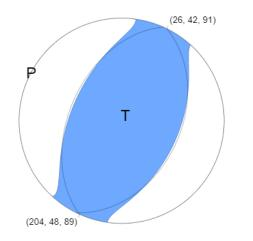
This cross section is oriented perpendicular to the Kuril-Kamchatka Trench. Earthquakes deeper than 100 km are within the subducting lithosphere of the Pacific Plate.

The March 25 earthquake occurred as a result of reverse (thrust) faulting within the Pacific Plate directly beneath the plate boundary where it subducts beneath the Okhotsk microplate.



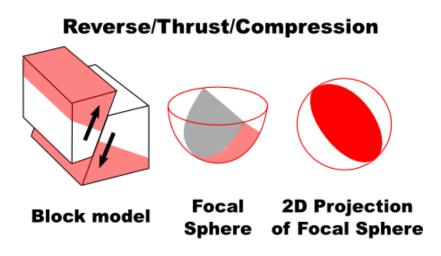


The focal mechanism is how seismologists plot the 3-D stress orientations of an earthquake. Because an earthquake occurs as slip on a fault, it generates primary (P) waves in quadrants where the first pulse is compressional (shaded) and quadrants where the first pulse is extensional (white). The orientation of these quadrants determined from recorded seismic waves determines the type of fault that produced the earthquake.

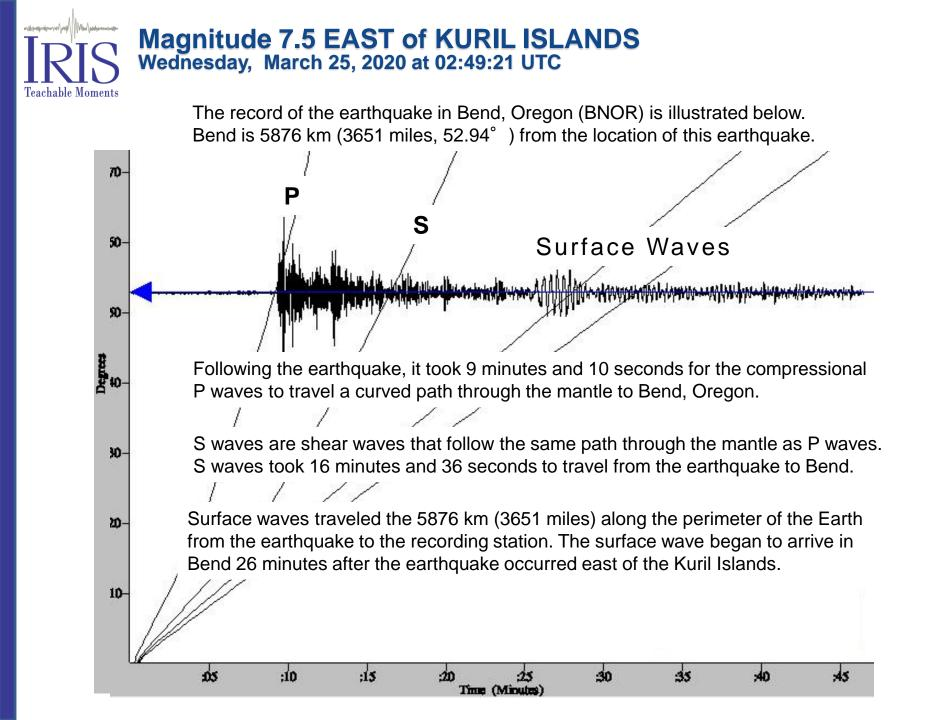


USGS W-phase Moment Tensor Solution

The tension axis (T) reflects the minimum compressive stress direction. The pressure axis (P) reflects the maximum compressive stress direction.



In this case, the focal mechanism indicates this earthquake occurred as the result of thrust faulting within the Pacific Plate.



Teachable Moments are a service of

The Incorporated Research Institutions for Seismology Education & Public Outreach and The University of Portland

Please send feedback to tkb@iris.edu

To receive automatic notifications of new Teachable Moments subscribe at <u>www.iris.edu/hq/retm</u>





